


Orienteering Event Safety Plan

Thumb Butte Spence Creek Prescott, Arizona




Event Director		Cell:	
Cell Reception			
Emergency Medical Service	Ambulance Police Fire Search	911 (reception is spotty and could be unreliable) Cell coverage maps indicate spotty 2 to 4 bar reception possible on Iron Springs Road.	
For Responders	Event Location - Registration Table		
	From intersection with Willow Creek Road/Miller Valley Road, travel Iron Springs Road approximately 4.4 miles to the unmarked road "Forest Trail 332, event is about a quarter of a mile south down the forest road, Prescott, Arizona		
Event Location (UTM)	357943.98, 3827768.03		
Event Location (Lat/Long)	34.581892,-112.548845 34°34'54.8"N 112°32'55.8"W		
Event Location (Directions)	 From Prescott's Northwest corner of Courthouse Square, travel north on Montezuma Street approximately one mile to where it curves to the west and turns into Whipple Street. Continue approximately 0.7 miles on Whipple Street to the intersection with Willow Creek Road/Miller Valley Road. At this point, the street becomes Iron Springs Road. Continue west/northwest on Iron Springs Road approximately 4.4 miles to the unmarked road "Forest Trail 332". The turnoff is on the south side of Iron Springs road approximately 0.4 miles after milepost 4. An orange and white orienteering sign will mark the entrance to the road on the event day. 		
Contacts			
Local Emergency Room Hospital	Yavapai Regional Medical Center West 1003 Willow Creek Rd, Prescott, AZ 86301 (928) 445-2700	Approximately 5 miles Directions: see Attachment 1	
Park Ranger	Bradshaw Ranger Station Cortez Office, 344 S Cortez St Prescott, AZ 86303 (928) 443-8000 - non emergency		
Police Department	Prescott Police Department (222 S Marina St, Prescott, AZ 86303 (928) 777-1900		



Orienteering Event Safety Plan

Thumb Butte Spence Creek Prescott, Arizona



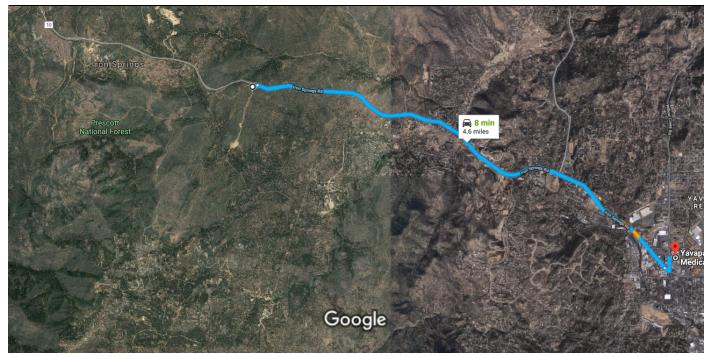
Fire Department	Prescott Fire Department Station 72 1700 W Iron Springs Rd, Prescott, AZ 86305	
	(928) 777-1700 - non emergency	

Attachment 1 Map to Local Emergency Hospital

Google Maps

34.581892, -112.548845 to Yavapai Regional Medical Center West

Drive 4.6 miles, 8 min



Imagery ©2018 Google, Map data ©2018 Google 2000 ft ____

34.581892, -112.548845

1. Head east on Forest Trail 332 toward Iron Springs Rd

262 ft

2. Turn right onto Iron Springs Rd

4.4 mi

3. Sharp left onto Willow Creek Rd

Destination will be on the right

0.2 mi

Yavapai Regional Medical Center West

1003 Willow Creek Rd, Prescott, AZ 86301

These directions are for planning purposes only. You may find that construction projects, traffic, weather, or other events may cause conditions to differ from the map results, and you should plan your route accordingly. You must obey all signs or notices regarding your route.

1 of 1 5/7/18, 7:50 PM